

October 2, 2023

Dear Neighbor,

We are writing to notify you that Kerr McGee Oil & Gas Onshore, LP, an Oxy USA Inc. subsidiary, is preparing to submit an application for a Weld County Oil and Gas Location Assessment (WOGLA) for a project in your community. In our commitment to being a good neighbor, we provide frequent and transparent information, seek community feedback, safeguard the environment, and protect the health and safety of employees and communities.

### Description of the project

The proposed HICKORY 10-34HZ project, as described in the following pages, consists of 12 oil and natural gas wells and a production facility. The timeline for development is based on obtaining the required permits and drilling rig availability. At this time, we estimate that drilling will start sometime between June and August 2024. However, we commit to keeping you updated throughout the permitting process and providing a detailed timeline before beginning construction. You can find project updates at <a href="https://www.OxyColoradoStakeholder.com/project-updates">www.OxyColoradoStakeholder.com/project-updates</a>.

### Standard practices and mitigation strategies

Our standard practices align with the guidelines of Weld County, the Energy & Carbon Management Commission (ECMC), and the Colorado Department of Public Health and Environment (CDPHE). We carefully planned this location's development and mitigation techniques to minimize any temporary impacts from our operations. Currently, mitigations during development include a robust traffic management plan, the as-needed installation of sound walls, and continuous sound and air monitoring. Note: The ECMC was known as the Colorado Oil and Gas Conservation Commission (COGCC) prior to July 2023.

Our team members will continue to work diligently to plan construction and operations with you in mind. We welcome your feedback and can be contacted anytime for questions and comments by email, phone, or mail. We will also consider all reasonable mitigation measures proposed to minimize adverse impacts of the proposed oil and gas location.

### Next steps

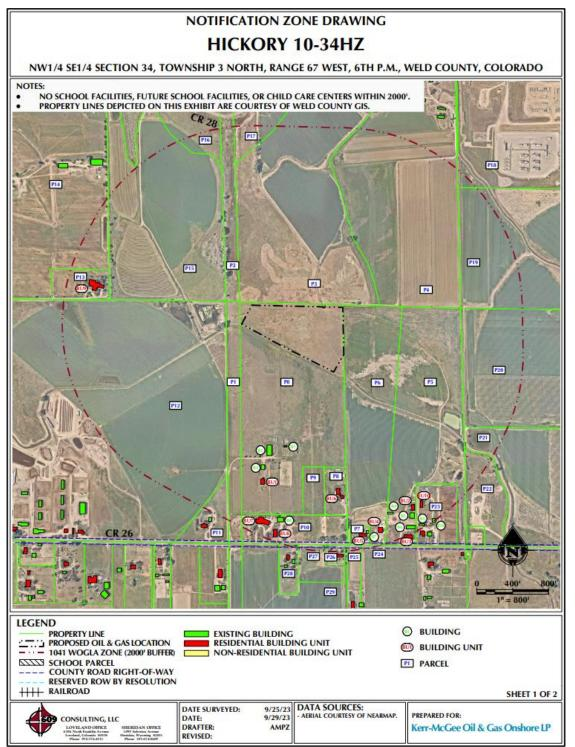
This project must undergo a comprehensive permitting process at both the local and state level. We will keep our website updated, and you will be notified by mail throughout the process. Please reach out to us or Weld County to discuss this project or to set up a meeting. We look forward to working with you.

Oxy Stakeholder Relations

1099 18th Street, Suite 700 Denver, CO 80202 866.248.9577 <u>ColoradoStakeholder@oxy.com</u> www.OxyColoradoStakeholder.com

# New Energy Development





Pad Name	Parcel #	Location	Disturbed Acreage	Operation Acreage
HICKORY 10- 34HZ	120934400006	SECTION 34, TOWNSHIP 3 NORTH, RANGE 67 WEST, 6TH P.M., WELD COUNTY, COLORADO	12.38 ACRES (During development)	7.17 ACRES (For life of wells)

# Notification Zone



PARCEL #	OWNER	MAILING ADDRESS	MAIL CITY	MAIL STATE	MAIL ZIP
120934400006	GERALD D. & KATHRYN J. HAMLIN	6678 SECRETARIAT DR.	LONGMONT	со	805037400
120934000010	PUBLIC SERVICE CO OF COLORADO TAX SERVICE DEPARTMENT	PO BOX 1979	DENVER	со	802011979
120934000014	PUBLIC SERVICE CO OF COLORADO TAX SERVICE DEPARTMENT	PO BOX 1979	DENVER	со	802011979
120934100002	CITY OF BRIGHTON	500 S 4TH AVE	BRIGHTON	CO	806013165
120934100001	RICHARD EUGENE COUFAL	9701 COUNTY ROAD 7	LONGMONT	CO	805046728
120934400008	ROXANNA MARIE SCHLAGEL	9833 COUNTY ROAD 26	FORT LUPTON	со	806219713
120934400007	BRANDON JAMES SCHLAGEL	5185 COUNTY ROAD 32	LONGMONT	СО	805049665
120934000031	MERRILL FAMILY TRUST	17829 W REDFIELD RD.	SURPRISE	AZ	853887595
120934400003	TIFFANY ANN EDWARDS	9743 COUNTY ROAD 26	FORT LUPTON	CO	806219708
120934400005	CHRISTOPHER D. EDWARDS	9743 COUNTY ROAD 26	FORT LUPTON	CO	806219708
120934000042	GARY R. & DEBRA K. SUTTON	9533 COUNTY ROAD 26	FORT LUPTON	со	806219708
120934300002	STEVEN A. & KATHLEEN A. MCCLAY	9033 COUNTY ROAD 26	FORT LUPTON	СО	806219715
120934300003	STEVEN A. MCCLAY C/O COTTONWOOD DAIRY	9033 COUNTY ROAD 26	FORT LUPTON	со	806219715
120934200005	TOM & STEPHANIE BENNETT	4409 CORIOLIS WAY	FREDERICK	CO	805045499
120934200006	TOM & STEPHANIE BENNETT	4409 CORIOLIS WAY	FREDERICK	CO	805045499
120934200004	ROBERTA M. WILSON	2108 CALAIS DR	LONGMONT	CO	805041720
120934000034	JAMES R. WILSON (COAL RIDGE LAND CO)	PO BOX 65	PLATTEVILLE	со	806510065
120927000031	LUPTON MEADOWS RESERVOIR	NON ASSESSABLE	-	-	-
120935200040	KERR MCGEE GATHERING LLC ATTN: TRAVIS HOLLAND - APC PROPERTY TAX	PO BOX 173779	DENVER	со	802173779
120935000029	OKIKO & LILLIAN Y. MATSUSHIMA	12745 COUNTY ROAD 21 1/2	FORT LUPTON	CO	806219644
120935000038	OKIKO & LILLIAN Y. MATSUSHIMA	12745 COUNTY ROAD 21 1/2	FORT LUPTON	CO	806219644
120935300031	RONALD L. & KAREN MATSUSHIMA	12745 COUNTY ROAD 21 1/2	FORT LUPTON	CO	806219644
120935300030	L & F DAIRY	116 GRAND VIEW CIR	MEAD	CO	805429002
120934000037	L & F DAIRY	116 GRAND VIEW CIR	MEAD	со	805429002
131103100002	VIRGINIA E. RUGE	9880 COUNTY ROAD 26	FORT LUPTON	CO	806219714
131103000072	LUKE E. & REBA L. KOSOROK	9772 COUNTY ROAD 26	FORT LUPTON	CO	806219714
131103000041	CHRISTOPHER & KELLI ORMSBY	9700 COUNTY ROAD 26	FORT LUPTON	CO	806219714
131103100090	RICHARD L. HEIN	5290 E YALE CIR STE 103	DENVER	CO	802226927
131103100084	D C GOODSELL	9596 COUNTY ROAD 26	FORT LUPTON	CO	806219714
131103100091	RICHARD L. HEIN	5290 E YALE CIR STE 103	DENVER	CO	802226927

# Our Commitment To You



## Our Best Practices and Mitigation Measures

We strive to make our activities compatible with the surrounding community and use various mitigation techniques to reduce the temporary impacts associated with development. Our team designs each location after careful consideration of the area's specific attributes. Although some of our operations are conducted 24/7, we aim to minimize non-essential work during the night. For each well pad, we deploy the following strategies to mitigate possible impacts including:

### Noise



We use upgraded drilling rigs with noise-reducing features and quiet hydraulic fracturing technology. These features reduce the noise from our operations. In addition to mitigating noise at the source, we also install sound walls, as needed, when we operate near communities.

## Light



We use Light-emitting Diode (LED) lights strategically oriented away from homes, making our operations less visible to our neighbors.

### Dust



We work to mitigate dust by applying dust suppression to the roads as needed. Various techniques to be used include installing tracking pads and sediment traps, hydro mulching and/or hydroseeding topsoil piles, seeding disturbed soils, and placing and compacting a gravel layer on the working pad surfaces and access roads.

### Odor



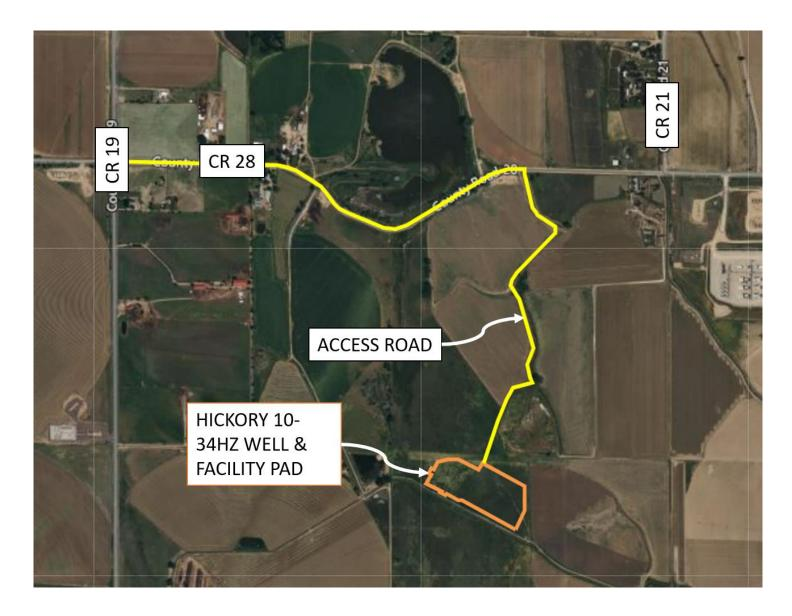
To counteract any potential hydrocarbon odor during our drilling operations, we are using Group III drilling mud.

# Our Commitment To You Our Best Practices and Mitigation Measures

## Traffic Management Plan

One part of the comprehensive permitting process is developing a traffic management plan. This includes specific routes for all traffic coming to and leaving the proposed project locations. To access the locations, drivers will utilize County Road 19, County Road 28, and an access road. Speed limits will be reduced to 10 mph on the access road and 5 mph once vehicles reach the well pad/facility.

We reduce traffic as much as possible through oil transfer and Water-On-Demand systems. The oil produced from our horizontal locations is transported off-site through a pipeline, eliminating the need for trucks. We transport the water used in hydraulic fracturing through our innovative Water-On-Demand pipeline system, further reducing truck traffic. Since its inception in 2012, these technologies have enabled us to eliminate 60 million miles of truck traffic from the roads in Weld County, reducing emissions, dust, road wear, and inconvenience to our neighbors. This system also mitigates our surface footprint by significantly reducing the tanks needed for water storage onsite during well completion. At this location, we estimate that our Water-On-Demand system will eliminate 175,000 truck trips.



# Our Commitment To You Our Best Practices and Mitigation Measures



## Air Quality

To ensure the wellbeing of you and your family and those living and working near our operations, we take action to reduce emissions and monitor air quality.

#### **Reducing Emissions**

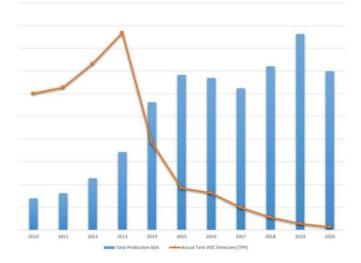
To reduce greenhouse gas emissions and utilize the valuable energy resources we produce, we select equipment and design our locations and procedures to minimize emissions. As you can see in the graph, we have been successful in our efforts.

1.Occidental is the first U.S. oil and gas company to endorse <u>The World Bank's Zero Routine Flaring by 2030</u> <u>initiative</u>. In Colorado, we have already achieved zero routine flaring.

2. During drilling, over 90% of the power comes from natural gas engines. In addition, the hydraulic fracturing pumping equipment is 100% powered by Tier IV diesel engines. Tier IV engines meet the latest and most stringent requirements for off-road diesel engines as designated by the U.S. Environmental Protection Agency (EPA).

3.Our innovative tankless production facility reduces air emissions in several ways. Tankless means we eliminated oil storage tanks, which significantly lowers facility emissions. Transporting oil off-site through a pipeline further reduces emissions associated with truck traffic. The design also uses compressed air to operate pneumatic controllers, which regulate pressure, flow, temperature, and liquid levels, on over 90% of our production. Using compressed air eliminates emissions that typically come from natural gas-driven pneumatic controllers.

Annual Oil Production Volume (bbls) and Actual Tank VOC Emissions (TPY)



#### **Monitoring Emissions**

During drilling and completions, independent third-party environmental air quality experts perform continuous air quality monitoring. The Colorado Department of Public Health and Environment (CDPHE) and the Colorado Oil and Gas Conservation Commission (COGCC) approve our air monitoring program and receive monthly reports. You can find the monthly monitoring reports created by the third-party consultant on our webpage under Project Updates.

Independent third-party air quality experts use traditional and innovative technologies to add context to and validate the data collected. Air monitoring stations include a weather station, a hydrocarbon analyzer, and carbon sorbent tubes. In addition, strategically placed air canisters may supplement data from the air monitoring stations. Air samples are collected and analyzed according to EPA standards. The results are compared to health guideline values set by the CDPHE.

Air monitoring data is collected continuously and is monitored 24/7 by our Integrated Operations Center (IOC). Our monitoring program establishes response and investigation levels designed to protect the health, safety, and welfare of communities, our employees, and the environment. Additionally, our 24/7 IOC ensures responses are both timely and effective.

To monitor emissions near our production facilities, we have an in-house emissions team that conducts leak detection and repair inspections. During the production phase, every facility is inspected periodically by trained individuals using a handheld infrared camera. We also use infrared camera-equipped drones and conduct frequent audio/visual/olfactory inspections to detect and control emissions.



### **Groundwater Protection**

We conduct baseline water-quality sampling and construct double-walled produced water sumps and secondary containment for operations. Sensors between the walls of the water sumps and additional automation allow us to remotely monitor fluid levels and remotely shut in the wells if we detect an issue.

# Phases of Energy Development

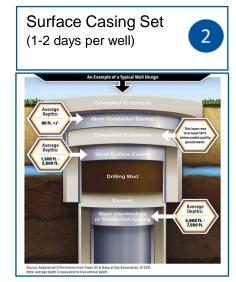


### For more information, please visit www.OxyColoradoStakeholder.com/Oil-and-Gas-101

Pad Construction (30-45 days per pad)



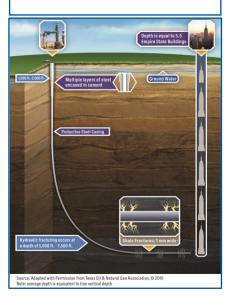
Standard construction equipment prepares the well site. A wall may be installed to reduce or minimize noise and light during development.



A drilling rig begins the underground construction process by installing steel pipe and cement (surface casing) to protect groundwater. Surface casing is set at least 50' below the aquifer, typically about 1,000' below the surface.



(4-6 days per well)



**Production Facility** 

(30-45 days per facility)

Construction

A production rig arrives and drills to a depth of 7,000 to 8,000 feet. The horizontal portion of the wellbore can extend more than two miles. Additional layers of protective steel casing and cement are installed.

Production facilities are

constructed adjacent to

the wells to collect and

separate the oil, natural

gas, and water that are

production is 30-45 days


of work, completed in

stages over about four


produced. Facility

months.

5



**Reclaim Well Site** (60 days per pad)



6

Hydraulic Fracturing: A safe, highly engineered technology developed in the 1940s. Fluid is pumped over a mile below the earth's surface under pressure to create hairline fractures in the rocks.

Flowback: After fracturing, the wells are opened, and oil and gas flow into the mobile production facility.

Well clean-out and Tubing: The wells are cleaned out to remove excess sand and install the production tubing.

Once development phases are complete, the pad is reclaimed to the largest extent possible to match the existing landscape. Each well will produce energy vital to the health and welfare of our communities for decades to come.

# Contacts







Margaret Hess Sr. Stakeholder Relations Analyst 1099 18<sup>th</sup> Street, 7<sup>th</sup> Floor, Denver, CO 80202 Office 970.515.1556 <u>Coloradostakeholder@oxy.com</u> <u>www.OxyColoradoStakeholder.com</u> Oxy Integrated Operations Center (IOC) 970.515.1500 Real-time monitoring of wells, water tanks, and production facilities 24 hours a day, 365 days a year



Weld County Oil and Gas Energy Department 970.400.3580 | oged@weldgov.com www.weldgov.com/Government/Departments /Oil-and-Gas-Energy For information about this project, please contact us regarding HICKORY 10-34HZ



Department of Natural Resources

Energy & Carbon Management Commission (ECMC) 303.894.2100 ecmc.state.co.us